
Street Improvements in the Historic Downtowns of:

Duvall & Snoqualmie









Introductions



www.kpg.com

27 year old Municipal Design Firm

- Landscape Architecture and Urban Design
- Engineering: Civil, Storm, Utilities, Traffic
- Transportation Planning
- Architecture
- Survey
- Construction Management
- Aviation

Goals

Connections and Placemaking



Create connections between past & present.

Express history in a contemporary way.

Enhance identity, friendliness & livability.

Provide safe, functional & maintainable projects.

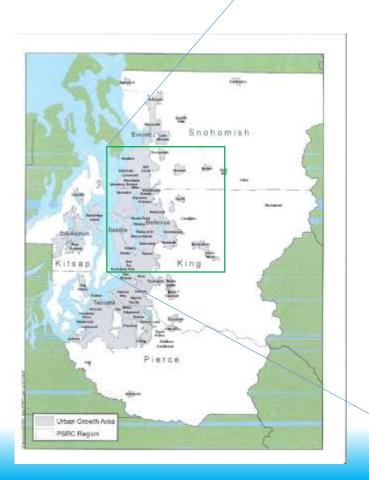
Nature

Nature - Snoqualmie Valley





Nature - Urban Growth Boundaries





Nature – Valley Living



Today – Valley Living










Today – Valley Living

















Nature – Valley Living



Elk Herd ~500 living in the valley at Meadowbrook Farm

History

History - Snoqualmie Valley








- First settlers Snoqualmie
 Tribe
- 1850's Searching for coal
- 1850's Settled
- 1870's Logging
- 1880's Hops grown
- 1900's Dairy farms
- 1903 Snoqualmie incorporation
- 1913 Duvall incorporation
- 1968 Piano Drop
- 2009 Duvall Main Street improvements
- 2010 Snoqualmie Phase 1
 Town Ctr Improvements

History - Duvall





Hippies!









History - Duvall





History - Snoqualmie






1890 Depot was built



1899
Power Plant one was built



National Register of Historic Places in 1992 as a Traditional Cultural Property for its association with the beliefs of the Snoqualmie people

History & Design

Yesterday Today Tomorrow

History is about:

Facts:

- Dates
- Events

Translation:

- Passed on Stories
- Lessons Learned
- Perspective

Today:

What we live with

We Create NEW HISTORY!

Street Project Issues

Project issues facing both projects

- Traffic Calming
- State Route/WSDOT coordination/design variances for sight distance/lane alignment/corner clearance.
- Pedestrian and Bicycle Facilities: Crosswalks
- Utility Undergrounding: Franchise utilities/vaults/costs
- Consensus for Placemaking/Theme
- Funding

Design Questions & Principles

- Create a "real" or "faux" historical streetscape?
- Type of street?
 - Retail Main Street (support businesses)
 - Don't compete with buildings and storefronts
 - Respond to today
 - Use the Main Street Approach
- Fundamentally a placemaking revitalization project
 - Residents look for meaning
 - Authenticity What makes it "real"?

Common Theme



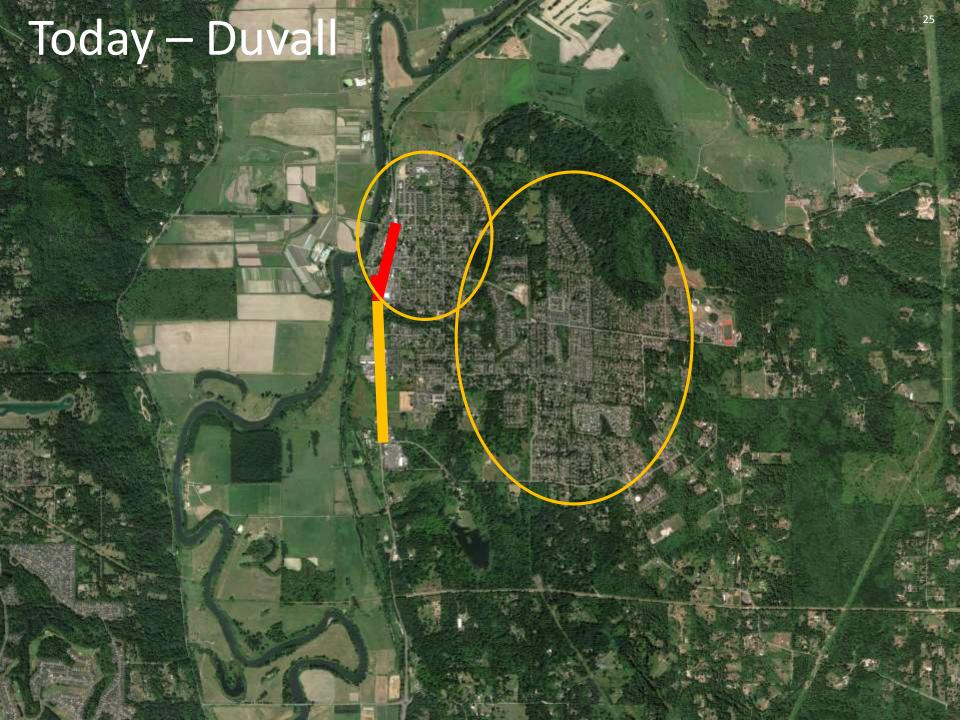
It's about the river!

Residents in the Valley connect with the River

Historic Duvall

Today – Duvall





Main Street – SR 203 c.2005



Main Street – SR 203 c.2005



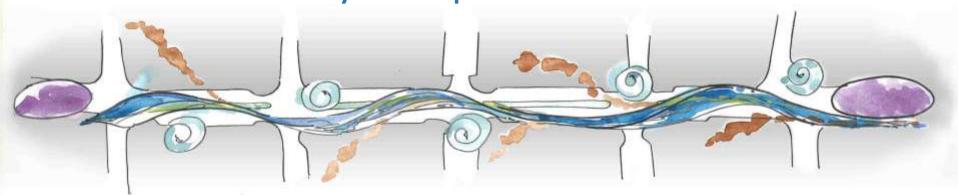
Main Street – Project Issues



- Parade Route/ Median
- State Route/WSDOT
- Crosswalks
- UtilityUndergrounding
- Funding

Main Street – Theme

Citizen Advisory Group wants a River theme!





How to lay it out?



Main Street – Cross Section











Main Street - Streetscape



Main Street – Layers of Art

Local Expressions

Gateway/Signs

Wood Banners (totems)

Mural Art on Retaining Wall

Back Benches & Trellis

Metal Plaque

Information Kiosk

Main Street – Local Expressions









Main Street - Gateways




Main Street – Wood Banners (totems)



Main Street – Wood Banners (totems)



Main Street – Wood Banners (totems)





Main Street – Benches and Trellis








Main Street – Plaques and Trellis







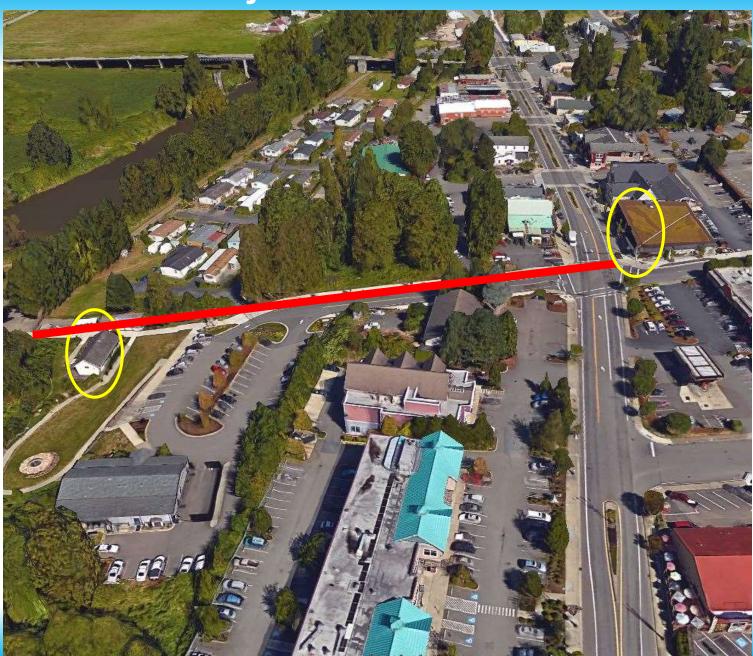
Main Street - Celebration!




Centennial Project



Centennial Project



Weaving a narrative...



Swing Bridge "...steamboat Loma whistles and makes the last boat trip through the town cranked swing bridge..."

wwll "...zero temperatures with 80mph winds, snow and ice skating on the river...Duvall 3rd bridge built and sidewalks for 4 blocks on both sides of Main Street..."

Piano Drop "...helicopter drops a piano from the sky while thousands gather to observe the musical strategic bombing..."

Microsoft "...Cedarcrest High School opens, McCormick Park developed, first traffic light and wave of new people on hill..."

Future "..."

...that creates a cultural tapestry

The Concept:



Centennial Project – Gateway



Centennial Gateway – Valley & Nature




Centennial – Public Art



Centennial Promenade – Passage





Centennial – History



Creating Expectation... to Destination!



Connections and Celebration!

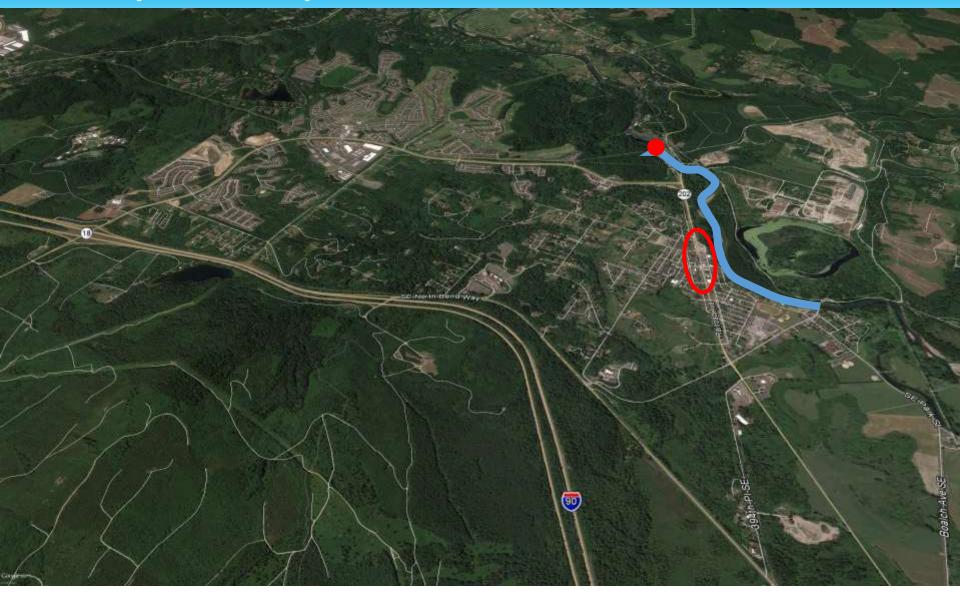


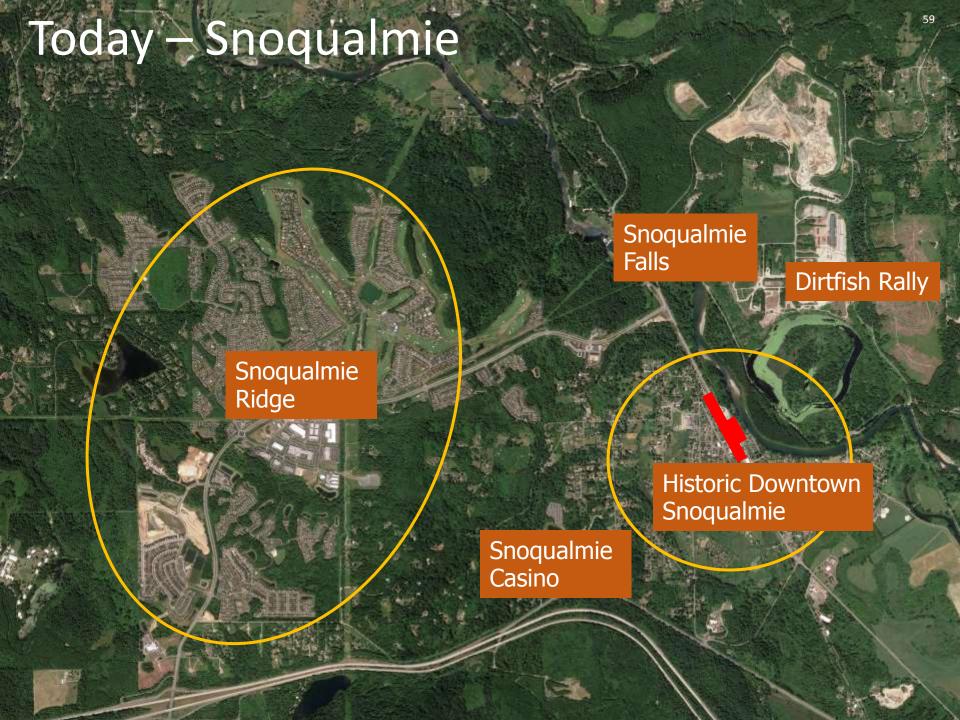





Historic Snoqualmie

Today – Snoqualmie






Railroad Avenue – SR 202 c.2005

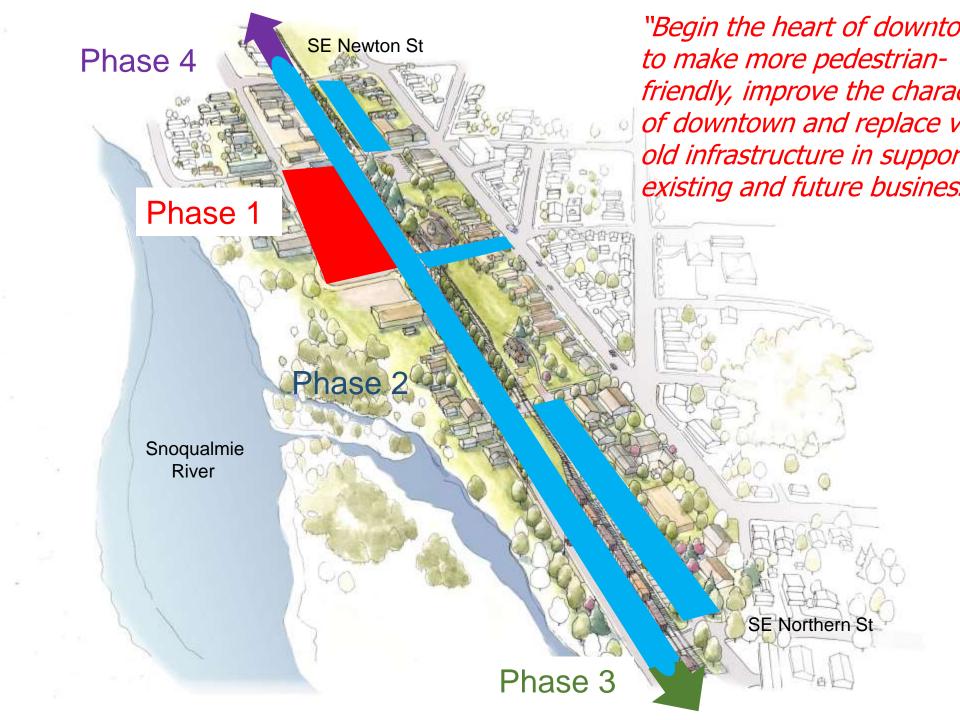












Railroad Avenue – SR 202 Project Issues

- Utility Undergrouding (transformers)
- State Route/WSDOT angle parking
- Crosswalks
- Legacy Tree Preservation
- Ped facilities/Bike Facilities
- Northwest Railway Museum (NRM)
- EDA grant project must be completed



Design Themes:

Snoqualmie River and Falls

Historic Downtown

Railroad

Natural Setting

Other Inspiration: City Hall





Concepts – Phase 1



Concepts – Phase 2



Concepts





Today - Town Center Phase 1




Today - Town Center Phase 1




Today - Town Center Phase 1



Today - Town Center Phase 1







Railroad Avenue Phase 2 – c.2014



Northwest Railway Museum







Railroad Avenue – c.2014





Legacy Trees

SNOQUALMIE LANDMARK FEATURE

Bandmill Wheel

This 11-foot diameter wheel was one of two that supported the 65-foot bandsaw blade of the Weyerhaeuser's Snoqualmie Falls sawmill head rig. The head rig itself was three stories high and made the initial cut in huge Douglas Fir logs. It was installed in 1917, when the Mill began operation, and was retired 1964, during which time it had cut more than 2.5 billion board feet of wood, or enough lumber logs to build 275,000 homes.

The retired machinery was Weyerhaeuser's last 11-foot rig in sawmill production, and was one of the last of its large size still operating in the nation. After it was replaced by a similar, but smaller, head rig, it was donated to the Snoqualmie Valley Historical Society by the Weyerhaeuser Company in September, 1967, on occasion of the Mills 50th anniversary (1917-1967).

SNOQUALMIE LANDMARK FEATURE

Story Pole

Carved in 1936 during the Great Depression, this story pole was created by Hugh H. Hinds - a Fall City resident, craftsman and Engineer in Seattle. The Story pole was commissioned by George Foster Kelley, a Valley pioneer of 1898, who raised the costs for crafting and maintaining it. The Story Pole was repainted in the 1990's by totem carver and Native American Gregory Thomas, of the Nlaka'pamux or Nlakapamuk or Thompson River Salish. Although Hinds was a non-native carver and did not leave a written history on the creatures he carved, it is believed the Story Pole depicts a Thunderbird on top who creates thunder from the flap of his wings, providing both power and protection. The subsequent depictions may be of a wolf representing loyalty, and a Beaver

SNOQUALMIE LANDMARK TREES

Common Name: Western Red Cedar Botanical Name: Thuja Plicafa


Known as "The Tree of Life" by indigenous peoples of this area, the Western red cedar was used to make clothes, baskets, structures, bentwood boxes, tool handles, medicines and even dugout canoes, a tradition that continues today amongst the Snoqualmie Tribe. In the old-growth forests that once covered this area, there were cedars 20+ feet in diameter and over 200 feet tall. It is believed that one or more of these legacy trees are visible as saplings in the photo of Mt. Si taken from the depot turret circa 1910.

SNOQLIALMIE LANDMARK TREES

Common Name: Blue Atlas Cedar Botanical Name: Cedrus Atlantica Var. Glauca

The Blue Atlas Cedar originates from the mountains of Morocco and Algeria in North Africa. It is closely related to the Cedar of Lebanon (Cedrus libani). These cedars are mentioned extensively in ancient texts such as the Epic of Gilgamesh (written 4,700 years ago) and the Bible. In its native range the Blue Atlas can grow to over 120 feet high and 40 feet wide, though in cultivation it usually grows to only half this size. These two Blue Atlas Cedars are some of the finest specimens in the area. Despite their large size, they are approximately 100 years old.

Legacy Tree and Boardwalk Construction





Kiosk



30' wide mid-block crosswalk



Railroad Avenue – c.2014



Details



Artifacts










Public Art














Goals: Connections and Placemaking

Create connections between past & present.

Express history in a contemporary way.

Enhance identity, friendliness & livability.

Provide safe, functional & maintainable projects.



History meets Nature

Questions?



